Work Request No. 3961240 VENICE HIGH SCHOOL **EASEMENT**This Instrument Prepared By

Sec.<u>7 & 18, Twp 39</u> S, Rge <u>19</u>

Name: <u>Sue Bouffard</u>

Co. Name: School Board of Sarasota County
Address: 1960 Landings Boulevard

1960 Landings Boulevard Sarasota, Florida 34231 pg 1 of 5.

Parcel I.D.<u>0408-06-0001</u> (Maintained by County Appraiser) Form 3722 (Stocked) Rev. 7/94

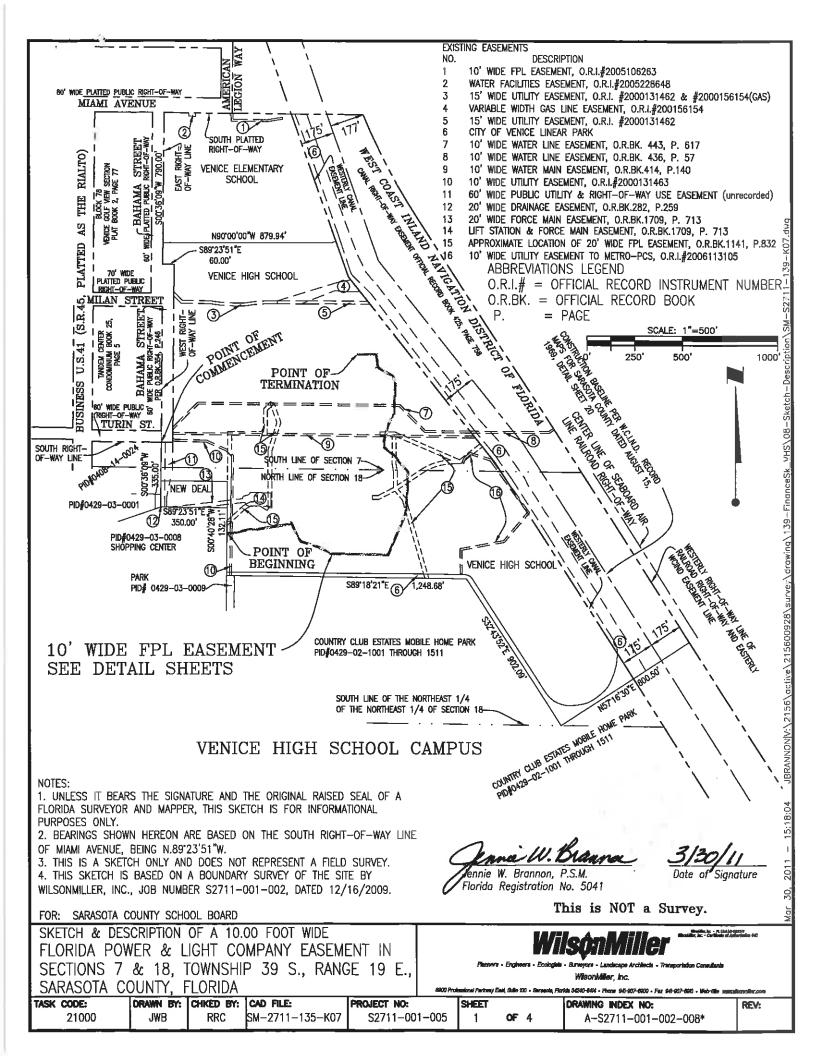
The undersigned, in consideration of the payment of \$1.00 and other good and valuable consideration, the adequacy and receipt of which is hereby acknowledged, grant and give to Florida Power & Light Company, its licensees, agents, successors, and assigns, an easement forever for the construction, operation and maintenance of overhead and underground electric utility facilities (including wires, poles, guys, cables, conduits and appurtenant equipment) to be installed from time to time; with the right to reconstruct, improve, add to, enlarge, change the voltage, as well as, the size of and remove such facilities or any of them within an easement 10 feet in width described as follows:

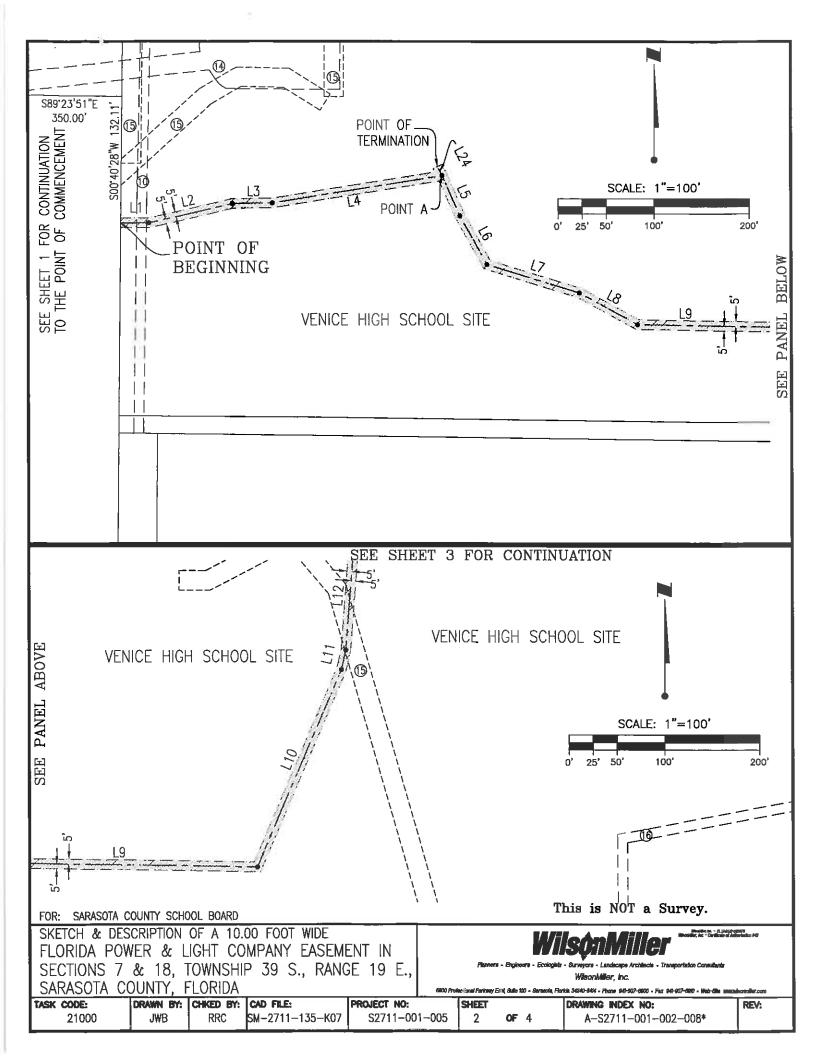
Reserved for Circuit Court			

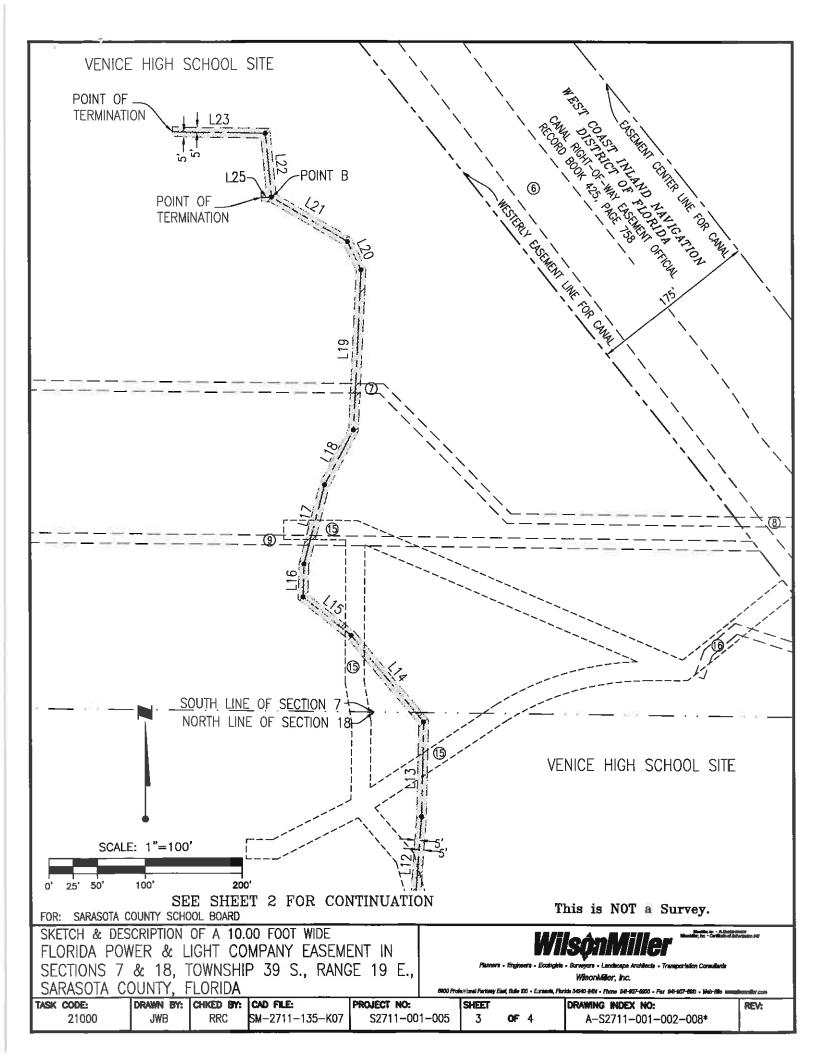
Survey documents attached.

Together with the right to permit any other person, firm or corporation to attach wires to any facilities hereunder and lay cable and conduit within the easement and to operate the same for communications purposes; the right of ingress and egress to said premises at all times; the right to clear the land and keep it cleared of all trees, undergrowth and other obstructions within the easement area; to trim and cut and keep trimmed and cut all dead, weak, leaning or dangerous trees or limbs outside of the easement area which might interfere with or fall upon the lines or systems of communications or power transmission or distribution; and further grants, to the fullest extent the undersigned has the power to grant, if at all, the rights hereinabove granted on the land heretofore described, over, along, under and across the roads, streets or highways adjoining or through said property.

N WITNESS WHEREOF, the undersigned has signed and se	aled this instrument on, 20		
Signed, sealed and delivered in the presence of:	School Board of Sarasota County (Corporate's name)		
(Witness' Signature)	By:(President's Board Chair signature)		
Print Name:(Witness)	Print Name: Frank Kovach		
(vvitness)	Print Address: 1960 Landings Boulevard		
ANT: 18'	Sarasota, Florida 34231		
(Witness' Signature) Print Name:	Attest:(Secretary's signature)		
(Witness)	Print Name:		
	Print Address:		
	(Corporate Seal)		
	The foregoing instrument was acknowledged before me by, and		
	President and Secretary of		
	rporation, on behalf of said corporation, who are personally		
known to me or have produced as identification)	identification, and who did (did not) take an oath. (Type of		
My Commission Expires:	Notes D. U.S. Constant		
	Notary Public, Signature		
	Print Name		







30,

	LINE TABLE	
LINE	BEARING	LENGTH
L1	S89°48'41"E	28.96'
L2	N7 <u>7</u> '07'11"E	90.30'
L3	N8 <u>9"19</u> "21"E	42.63'
L4	N80°46'11"E	178.47
L5	S23'47'02"E	45.85
L6	S29'14'10"E	57.77
L7	S72°51'00"E	99.65'
L8	S61*37'30"E	68.86
L9	S89*01'07"E	299.61'
L10_	N23'21'36"E	221.90'
L11	N13°06'17"E	20.96'
L12	N04°29'39"E	106.33'
L13	N01°31'53"E	97.77'

	LINE TADLE			
LINE TABLE				
LINE	BEARING	LENGTH		
L14	N39°48'37"W	116.88'		
L15	N51°25'26"W	63.74		
L16	N01°51'43"E	33.83'		
L17	N14*46'48"E	84.91		
L18	N28*06'16"E	64.53		
L19	N02*57'06"E	166.65'		
L20	N25'30'19"W	32.56'		
L21	N59°40'44"W	91.30'		
L22	N05'26'38"W	66.86'		
L23	N88*58'17"W	97.41		
L24	N27*28'18"W	10.54		
L25	S88*14'42"W	10.81		

DESCRIPTION (written by the undersigning Surveyor & Mapper):

A 10.00 foot wide strip of land lying in Sections 7 and 18, Township 39 South, Range 19 East, Sarasota County, Florida, the center line of which is described as follows:

Commence at a point where the south extension of the west right-of-way line of Bahama Street (60 foot wide public right-of-way) as recorded in Official Record Book 354, Page 246, Public Records of Sarasota County, Florida. intersects the south right-of-way line of Turin Street (60 foot wide platted public right-of-way); thence S.00°36'09"W., a distance of 335.00 feet; thence S.89°23'51"E., a distance of 350.00 feet; thence S.00°40'28"W., a distance of 132.11 feet to the POINT OF BEGINNING; thence S.89°48'41"E., a distance of 28.96 feet; thence N.77°07'11"E., a distance of 90.30 feet; thence N.89°19'21"E., a distance of 42.63 feet; thence N.80°46'11"E., a distance of 178.47 feet to a point hereinafter referred to as POINT A; thence S.23*47'02"E., a distance of 45.85 feet; thence S.29°14'10"E., a distance of 57.77 feet; thence S.72°51'00"E., a distance of 99.65 feet; thence S.61°37'30"E., a distance of 68.86 feet; thence S.89°01'07"E., a distance of 299.61 feet; thence N.23°21'36"E., a distance of 221.90 feet; thence N.13°06'17"E., a distance of 20.96 feet; thence N.04°29'39"E., a distance of 106.33 feet; thence N.01°31'53"E., a distance of 97.77 feet; thence N.39°48'37"W., a distance of 116.88 feet; thence N.51°25'26"W., a distance of 63.74 feet; thence N.01°51'43"E., a distance of 33.83 feet; thence N.14°46'48"E., a distance of 84.91 feet; thence N.28'06'16"E., a distance of 64.53 feet; thence N.02'57'06"E., a distance of 166.65 feet; thence N.25°30'19"W., a distance of 32.56 feet; thence N.59°40'44"W., a distance of 91.30 feet to a point hereinafter referred to as POINT B; thence N.05°26'38"W., a distance of 66.86 feet; thence N.88°58'17"W., a distance of 97.41 feet to the POINT OF TERMINATION.

BEGIN at POINT A as described above; thence N.27°28'18"W., a distance of 10.54 feet to the POINT OF TERMINATION. BEGIN at POINT B as described above; thence S.88'14'12"W., a distance of 10.81 feet to the POINT OF TERMINATION.

The limits of said strips of land are to be extended or shortened as necessary to maintain a continuous 10.00 foot wide strip along the routes described. The west limits of said strip will be the west property line which bears \$.00°40'28"W.

FOR: SARASOTA COUNTY SCHOOL BOARD

This is NOT a Survey.

SKETCH & DESCRIPTION OF A 10.00 FOOT WIDE FLORIDA POWER & LIGHT COMPANY EASEMENT IN SECTIONS 7 & 18, TOWNSHIP 39 S., RANGE 19 E., SARASOTA COUNTY. FLORIDA

WilsonMiller

filmille, by - A. Line, p-course oldfor, box - Cordinate of Authorizating (42)

Plannera - Engineera - Ecologista - Surveyora - Landacape Archilecta - Transportation Consultanta
Wilson-Miller: Inc.

6800 Proteinional Pertuny Ent, Sulle 100 - Extracte, Florida 34240-844 - Phone 941-907-6900 - Fax 941-907-8000 - Web-Sille manualiconniller.co

TASK CODE: DRAWN BY: CHKED BY: CAD FILE: PROJECT NO: SHEET DRAWING INDEX NO: REV: 21000 JWB RRC SM-2711-135-K07 S2711-001-005 4 OF 4 A-S2711-001-002-008*